PROPERTY 6114

Anson RV and Campground 35 +-Acres consists of 3 Tax Parcels

15 Acres Cleared

Across street from Anson County 50-acre park


Zoned for a campground and RV. Could be used for a sports arena


All plans approved.

State mandated inspections are ongoing.

Grading 60% done, 1 month more of grading to be done

Erosion control drain pipes installed





Permanent seeding, sodding or other means of stabilization are required when all construction work is completed according to the IMPDES first/fame's table.

A North Currian Department of Agriculture soils test (or equal) is highly recommended to be obtained for all wass to be seeded, putgoed, sodded or plated.

Uses seeding mit in Mary advoice but growing must cope and includes non-horse species that will enreliantly provide a parameter groundower. Sol this distabilities seeded is asset will not established must be spilled unformly over the soil with a concer density of all test 07%. Or conclude on the contraction of the spilled and seed the spilled accessed execution.

PERMANENT SEEDING RECOMMENDATIONS

..\NC-Environmental.jpeg

14

34

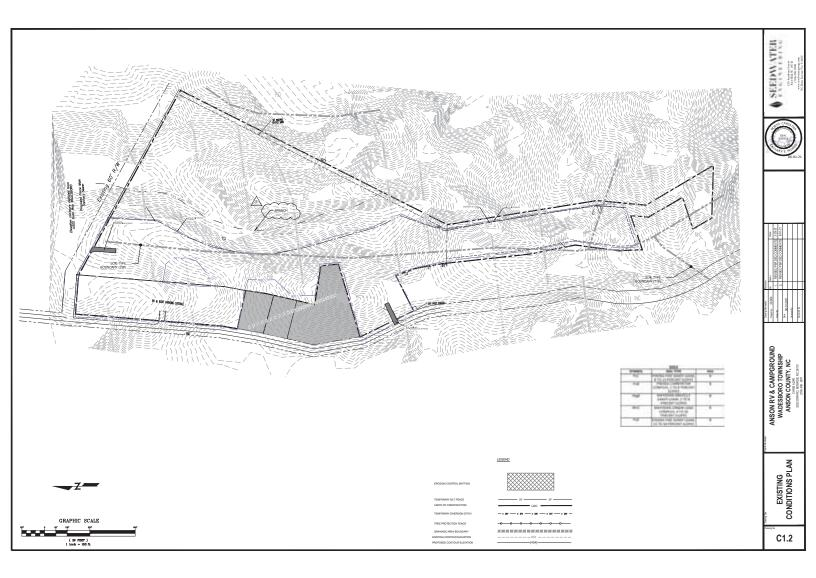
PROJECT NOTES

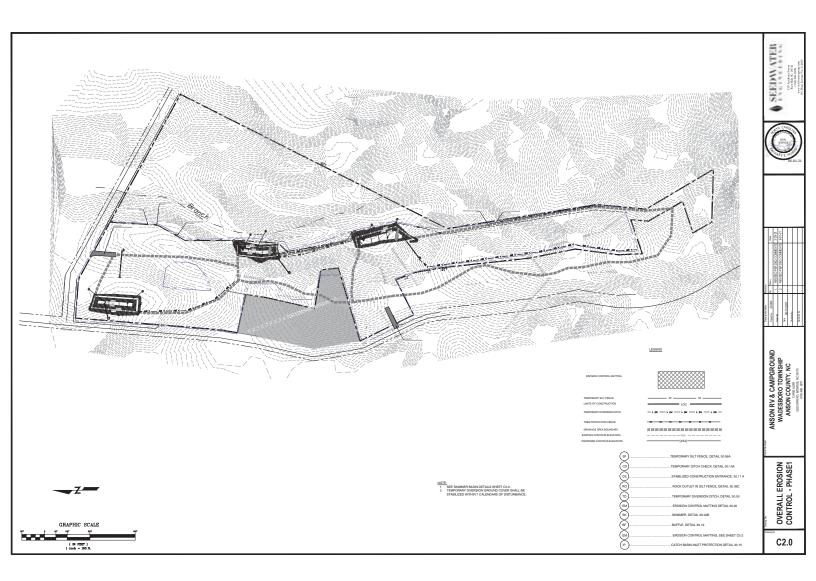
19. ONCE ENTIRE SITE HAS BEEN STABLED, CONTACT EROSION CONTROL INSPECTOR FOR APPROVAL TO REMOVE TEMPORARY EROSION CONTROL BEASERS.

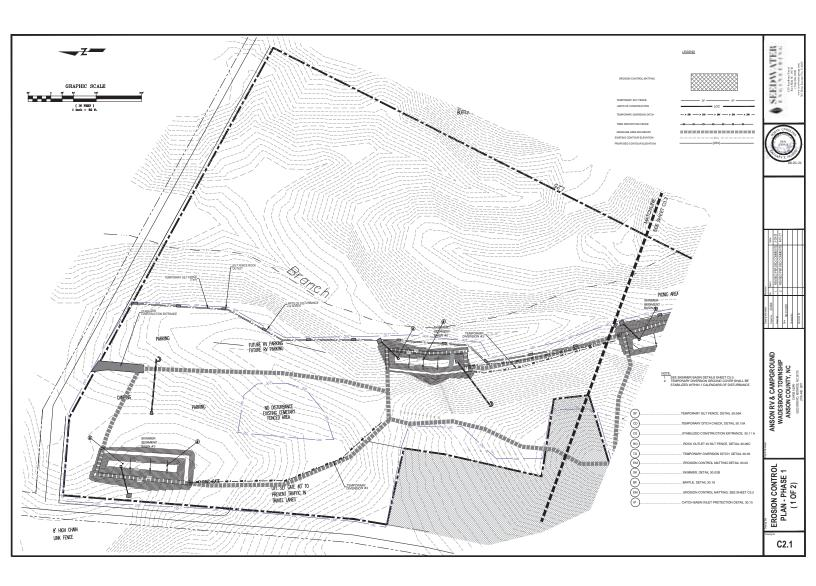
20. NOTICE OF TERMINATION CERTIFICATION MUST BE SUBMITTED UPON PROJECT CLOSEOUT.

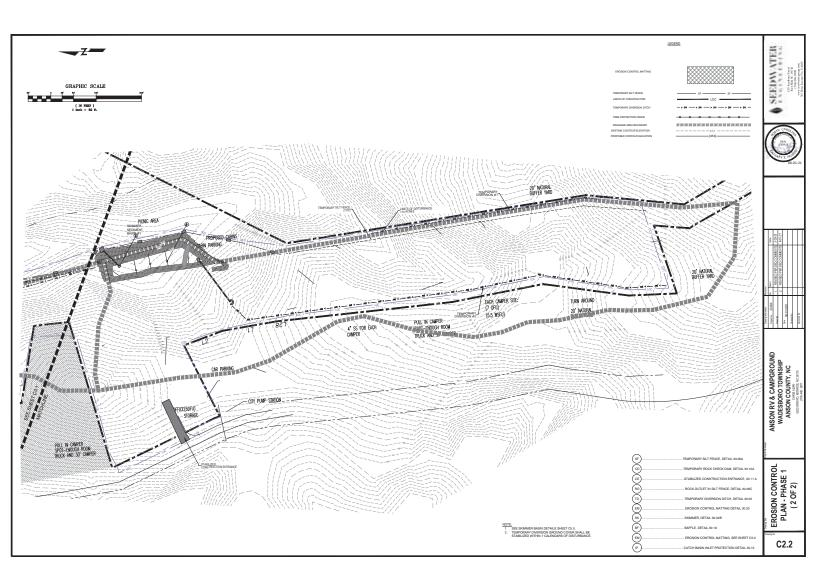
C1.1

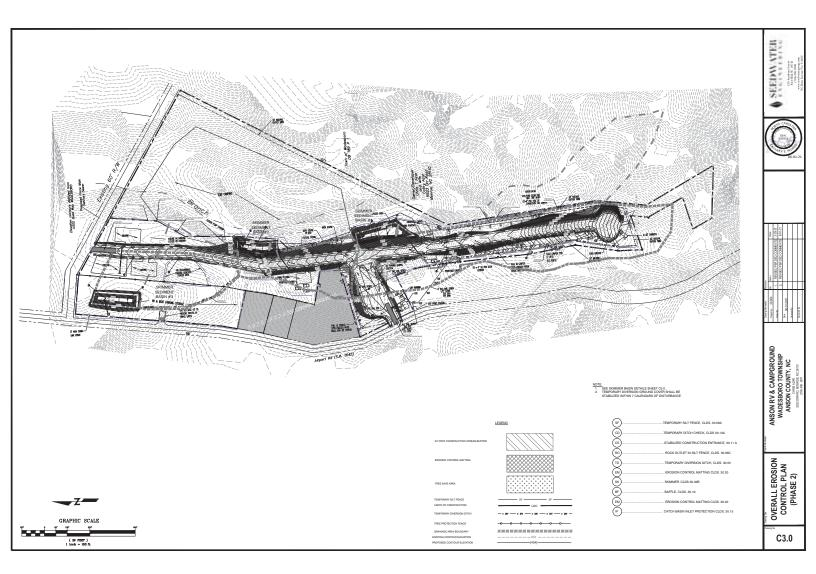
Carolina 811

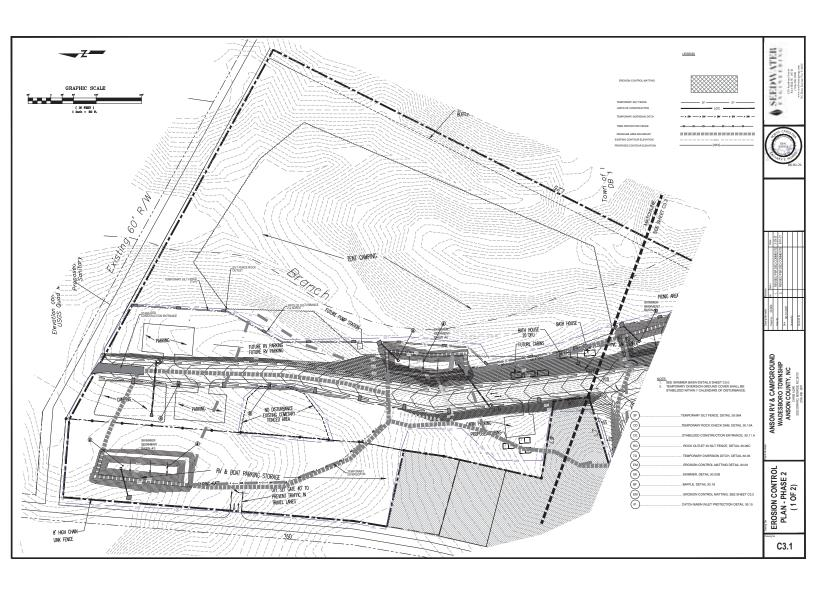


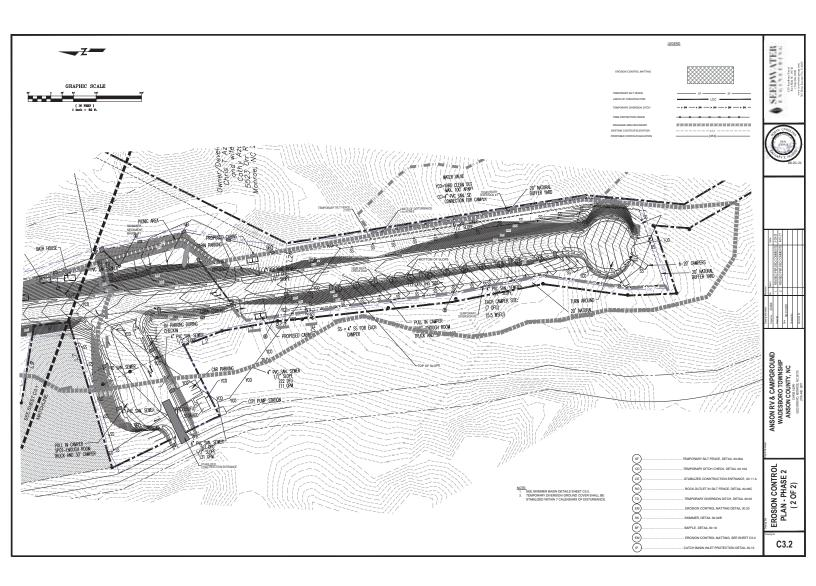


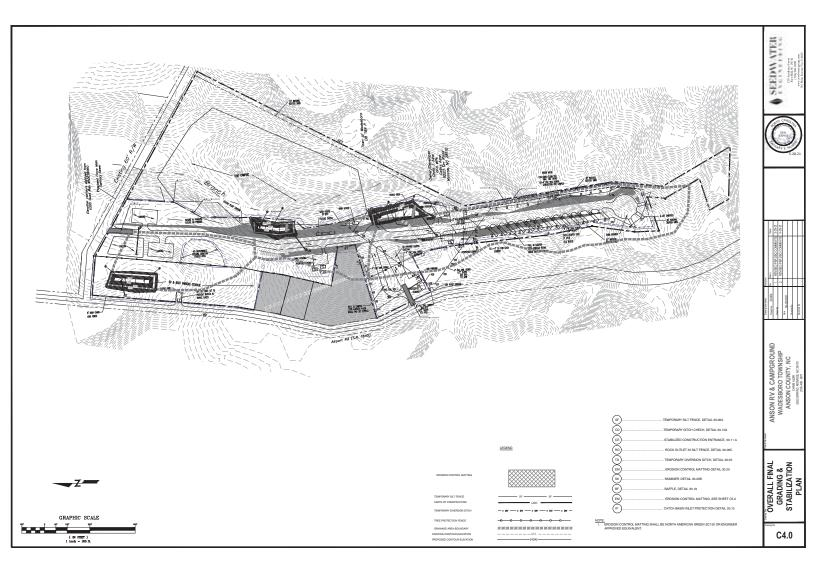


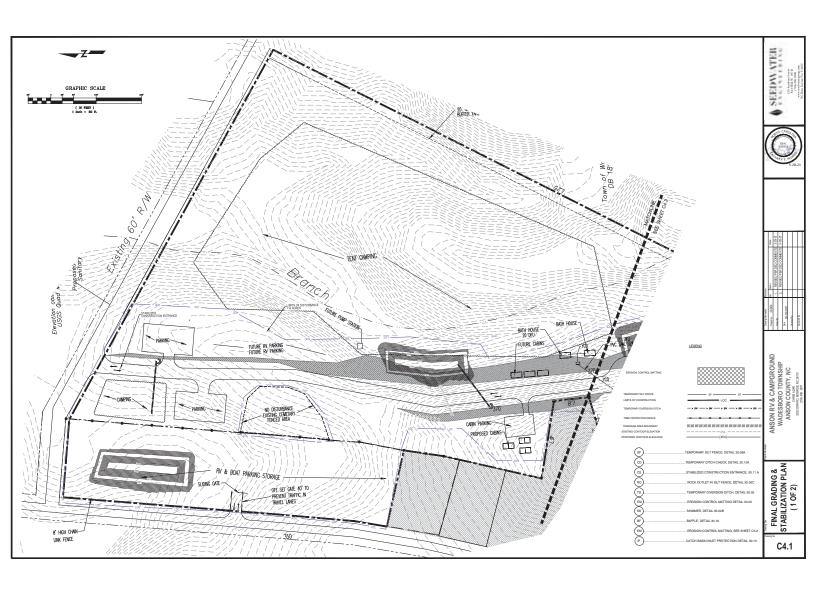


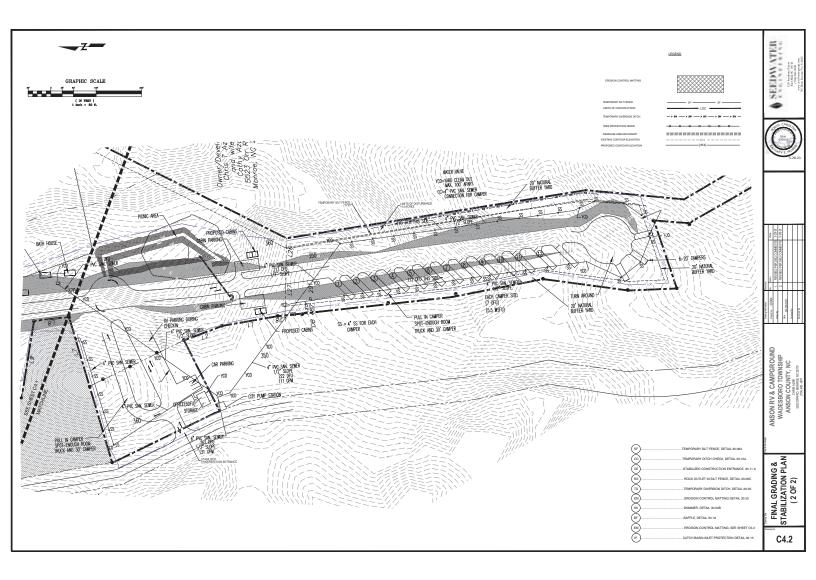


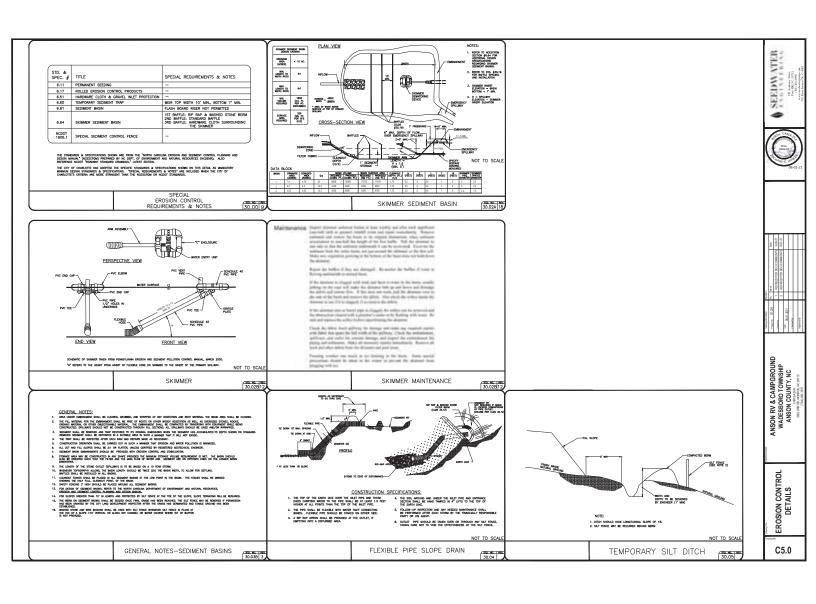


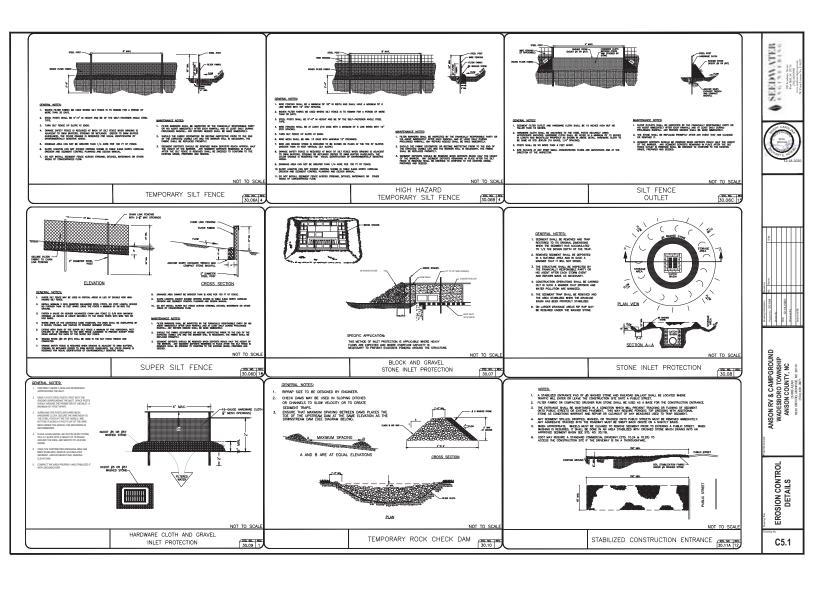

























ANSON RV & CAMPOROUND
WADESBORO TOWNSHIP
ANSON COUNTY, NC
CHEALAR
SECONDED, MARKER KN 2019
(TOWALE 3071)

GROUND STABILIZATION & SELF-INSPECTON NOTES

C5.3

