Sale #	PIP#	Physical Address	Legal
2128	1	6205 E NEWTON ST Bay St Louis MS	16 BAYSIDE PK SUB UN 2 BLK 146
2128	2	6151 W Pike Street Bay St Louis MS	BAYSIDE PK SUB UN 2 BLK 153 LOT 32
2128	3	6242 W Quitman St Bay St Louis MS	BAYSIDE PK SUB UN 2 BLK 153 LOT 41
2128	4	6204 W Quitman St Bay St Louis MS	BAYSIDE PK UN 2 BLK 153 LOT 44
2128	5	6286 W BENTON ST Bay St Louis MS	BAYSIDE PK UN 1 BLK 106 LOT 39
2128	6	6232 W HINDS ST Bay St Louis MS	BAYSIDE PK UN 1 BLK 122 LOT 39
2128	7	6228 W HINDS ST Bay St Louis MS	BAYSIDE PK UN 1 BLK 122 LOT 40
2128	8	7410 HANCOCK DR Bay St Louis MS	BAYSIDE PARK UNIT 3 BLK. 217 LOT 68



**Parcel Number:** 163F-0-06-103.000

Owner Name: RL REGI-MS DOUBLE H LLC

Owner Address: 700 NW 107 AVENUE SUITE 200

Owner City, State ZIP: MIAMI FL 33172

Physical Address: Improvement Type:

Year Built: Base Area:

**Adjusted Area:** 

**Improvement Value:** 0

Land Value: 3000 Total Value: 3000

**Estimated Tax: 44.46** 

**Homestead Exemption:** No

Deed Book: 2016 Deed Page: 818

Legal Description 1: 16 BAYSIDE PK SUB UN 2 BLK 146

Legal Description 2: Legal Description 3: Legal Description 4: Legal Description 5: Legal Description 6:

**Longitude:** -89.43438911682378 **Latitude:** 30.286781237433637

**Square Footage:** 6011.810345226806

# Geoportal Map



DISCLAIMER: Any user of this map product accepts its faults and assumes all responsibility for the use thereof, and further agrees to hold Hancock County harmless from and against any damage, loss or liability arising from any use of the map product. Users are cautioned to consider carefully the provisional nature of the maps and data before using it for decisions that concern personal or public safety or the conduct of business that involves monetary or operational consequences. Conclusions drawn from, or actions undertaken, on the basis of such maps and data, are the sole responsibility of the user.

November 8, 2017

1 inch = 112 feet 0 60 120 180 240 Feet

Parcel Number: 163F-0-06-322,000 Owner Name: RL REGI-MS DOUBLE H LLC

Owner Address: 700 NW 107 AVENUE SUITE 200

Owner City, State ZIP: MIAMI FL 33172 **Physical Address:** 

Improvement Type:

Year Built: Base Area:

**Adjusted Area:** 

Total Value:

Improvement Value: I and Value:

6000

6000

88.91

**Estimated Tax:** Homestead Exemption: No

Deed Book: 2016 Deed Page: 818

Legal Description 1: BAYSIDE PK SUB UN 2 BI K 153

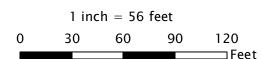
Legal Description 2: 32 & 41

Legal Description 3: Q-0-332

Legal Description 4:

Geoportal Map





Parcel Number: 163E-0-06-320.000

Owner Name: RL REGI-MS DOUBLE H LLC

Owner Address: 700 NW 107 AVENUE SUITE 200

Owner City, State ZIP: MIAMI FL 33172

Physical Address: Improvement Type:

Year Built: Base Area:

**Adjusted Area:** 

Improvement Value: 0

Land Value: 3000 Total Value: 3000 Estimated Tax: 44.46

**Homestead Exemption:** No

Deed Book: 2016 Deed Page: 818

Legal Description 1: BAYSIDE PK UN 2 BLK 153 LOT 44

**Legal Description 2:** 

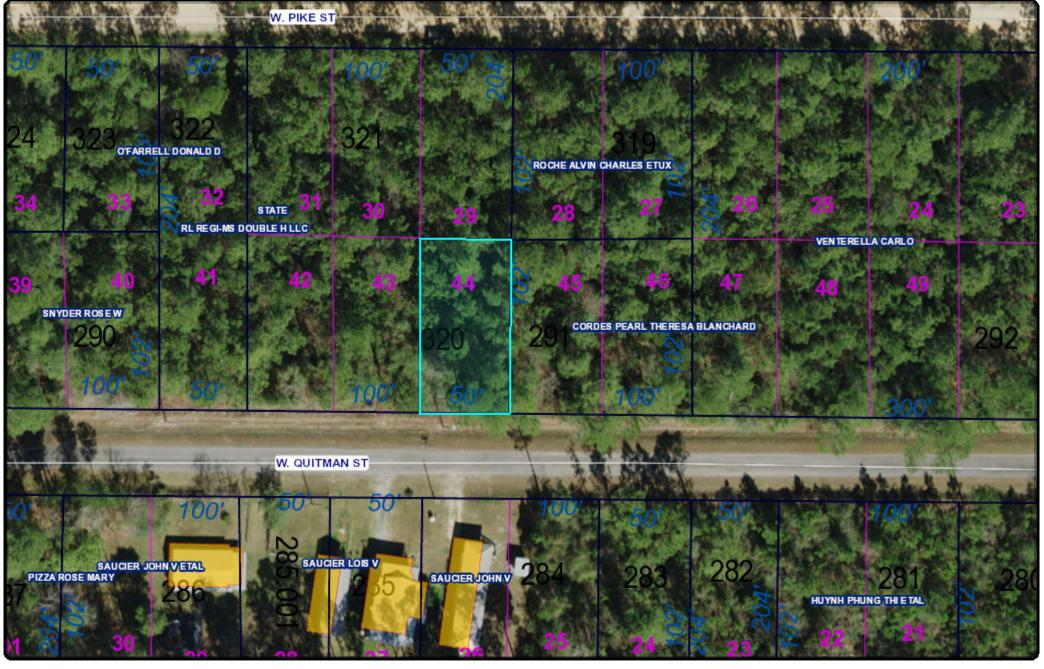
**Legal Description 3:** T-4-577

Legal Description 4: Legal Description 5: Legal Description 6:

**Longitude:** -89.44223973518862 **Latitude:** 30.286519790725986

**Square Footage:** 4936.480500739711

Geoportal Map



November 8, 2017

1 inch = 54 feet 0 25 50 75 100

Parcel Number: 163D-0-06-644.000

Owner Name: RL REGI-MS DOUBLE H LLC

Owner Address: 700 NW 107 AVENUE SUITE 200

Owner City, State ZIP: MIAMI FL 33172 Physical Address: 6286 W BENTON ST

**Improvement Type:** 

Year Built: Base Area:

**Adjusted Area:** 

**Improvement Value:** 0

Land Value: 3000 Total Value: 3000 Estimated Tax: 44.46

**Homestead Exemption:** No

Deed Book: 2016 Deed Page: 818

Legal Description 1: BAYSIDE PK UN 1 BLK 106 LOT 39

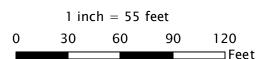
Legal Description 2: Legal Description 3: Legal Description 4: Legal Description 5: Legal Description 6:

**Longitude:** -89.44189061386379 **Latitude:** 30.296149572243664

**Square Footage:** 4915.771882856447

Geoportal Map





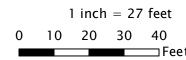
### **RL REGI-MS DOUBLE H** LLC Parcel Number: 163D-0-06-430 000 Owner Name: RL REGI-MS DOUBLE H HC Owner Address: 700 NW 107 AVENUE SUITE 200 Owner City, State ZIP: MIAMI FL 33172 **Physical Address:** Improvement Type: Year Built: Base Area: **Adjusted Area:** Improvement Value: Land Value: 6000 Total Value: 6000 **Estimated Tax:** 88.91 Homestead Exemption: No Deed Book: 2016 Deed Page: 818 Legal Description 1: BAYSIDE PK UN 1 BLK 122 LTS 39 Legal Description 2: & 40 **Legal Description 3:** Legal Description 4: **Legal Description 5:** Legal Description 6:

Lonaitude:

-89.4418338678351

Geoportal Map





Parcel Number: 163M-0-07-386.000

Owner Name: RL REGI-MS DOUBLE H LLC

Owner Address: 700 NW 107 AVENUE SUITE 200

Owner City, State ZIP: MIAMI FL 33172

**Physical Address: Improvement Type:** 

Year Built: Base Area:

**Adjusted Area:** 

Improvement Value: 0

Land Value: 3000 Total Value: 3000 Estimated Tax: 44.46

**Homestead Exemption:** No

Deed Book: 2016 Deed Page: 818

Legal Description 1: BAYSIDE PARK UNIT 3 BLK. 217 L

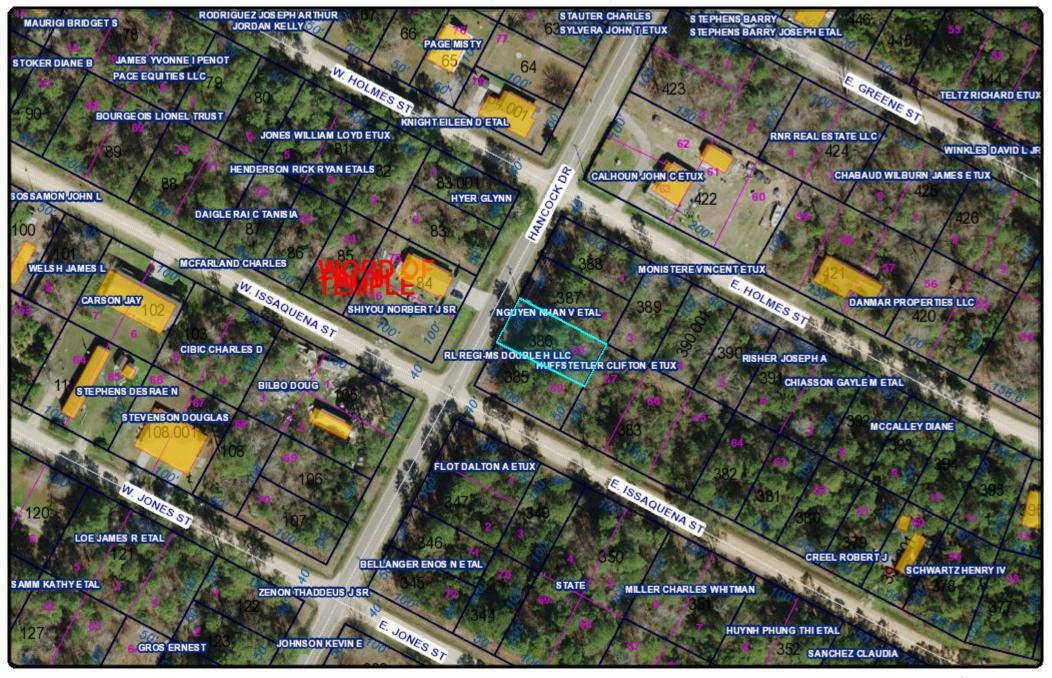
**Legal Description 2:** OT 68

Legal Description 3: Legal Description 4: Legal Description 5: Legal Description 6:

**Longitude:** -89.44138582850815 **Latitude:** 30.27960167064767

**Square Footage:** 5045.121258412627

## Geoportal Map



DISCLAIMER: Any user of this map product accepts its faults and assumes all responsibility for the use thereof, and further agrees to hold Hancock County harmless from and against any damage, loss or liability arising from any use of the map product. Users are cautioned to consider carefully the provisional nature of the maps and data before using it for decisions that concern personal or public safety or the conduct of business that involves monetary or operational consequences. Conclusions drawn from, or actions undertaken, on the basis of such maps and data, are the sole responsibility of the user.

